MINISTRY OF ENERGY PETROLEUM DIVISION (DGPC)

ONSHORE BLOCK BIDDING ROUND 2025

BLOCK: KHIU-II (3171-4)

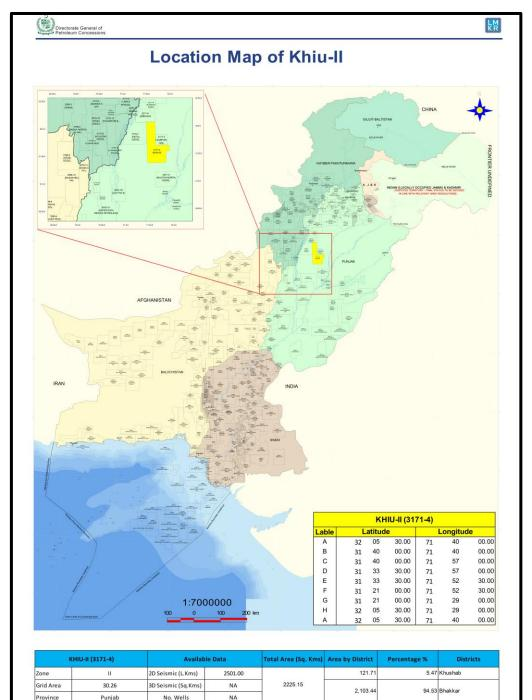


Smart Solutions for Today's Geoscientist



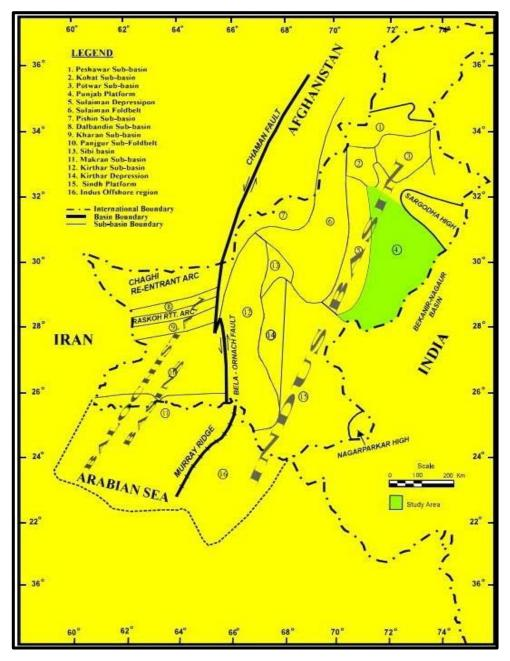
Introduction

- Khiu-II Block covers an area of 2225.15 Sq. Kms.
- Location: Khushab, Bakhar district, Punjab, Pakistan
- Geological Basin: Punjab Platform, Pakistan.
- The block falls in Prospectivity Zone II.
- Estimated Resources of the Central Indus Basin:
 - Oil: 2880 million barrels
 - Gas: 69.12 trillion cubic feet
- AMOCO and OGDCL acquired some 2D data approximately 2501.78 L. Kms in the block within the years 1973, 1980, 1984, 1989, 1990, 2014 and 2015.
- The Block is surrounded by Zindan-II (North), Fathepur (South), Multan North (South-East) and Hetu (West) blocks.



Geological Map

- The basins of Potwar and Kohat Formation formed as a result of compressional tectonics over the leading edge of the salt range decollement.
- The slabs of rock (Kohat and Potwar) were uplifted over the continued thrusting of the decollement and extend towards the Main Boundary thrusts.
- The structures formed thein are mostly fault bounded and heavily thrusted including reverse faults, duplex structures, compartmentalization and imbrication.
- Thick skinned tectonics are prevalent in these Basins, wherein a floor thrust is common from which various horse-splays of faults may arise.





Petroleum System

Source Rocks:

Sembar Formation (Cretaceous) and Intra-Formational Shale units are the source rocks in the area.

Reservoirs:

Pirkoh (Late Eocene), Habib Rahi(Middle Eocene), Sui main Limestone (Eocene), Dunghan (Paleocene) and first three sand intervals of Lower Goru Formation (Early Cretaceous) are reservoirs of the area.

Seal:

 Upper Goru Formation (Cretaceous), Ghazij Shale (Eocene) along with Sirki Shale (Eocene) acts as a seal.

Trap:


Both structural and stratigraphic traps are present.

AGE	ST	DAT			RESER	RESERVOIR POTENTIAL			FIELDS
	STRATIGRAPHY			LITHOLOGY	SOURCE	CAPROCK	RESERVOIR	SHOWS	
RECENT / PLIOCENE	ALLUVIUM / SIWALIKS								
LIOCENE N N N N N N N N N N N N N N N N N N	R	DRAZINDA MB.				C			
	KIRTHAR FM.	Ρ	IRKOH MB.				R		
		SIRKI MB.				C			
		HAE	BIB RAHI MB.				R	*	Mari
	LAKI FM.	GHAZIJ MB.				с			
	-	SUI MAIN LST. MB.					R	*	Kandhkot, Sui Qadirpur, Pirko
PALEOCENE	DUNGHAN FM.					С	R	*	Zarghun
	RANIKOT FM.					С	R	*	Pirkoh
	PARH FM.								
UPPER CRETACEOUS	GORU FM.	UPPER GORU MB.		222222					
		GORU	SHALE INTERVAL		s	с			
		ö"	"D" INTERVAL			C			
		VER ("C" INTERVAL		s	с	R	*	Sawan, Mari Latif
LOWER CRETACEOUS		LOWER	"B" INTERVAL		S	c	R	*	Miano,Rehma Kadanwari
			"A" INTERVAL		Ŭ	-	R	¥	
	SEMBAR			~~~~~	s				
JURASSIC	SIC CHILTAN								

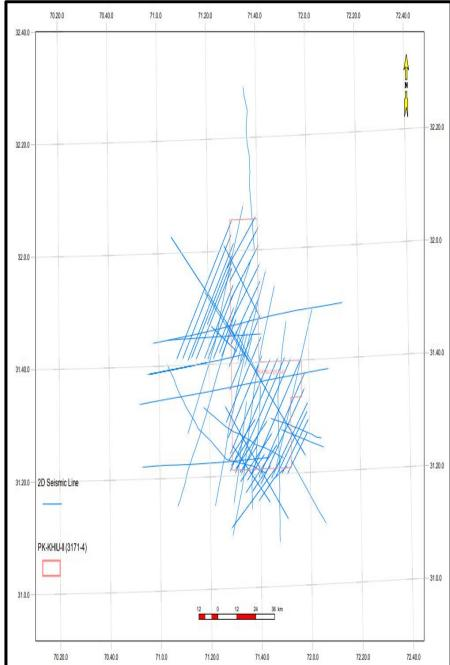


Tounkara, F., Ehsan, M., Nasar Iqbal, M., Al-Ansari, N., Hajana, M. I., Shafi, A., & Elbeltagi, A. (2023). Analyzing the seismic attributes, structural and petrophysical analyses of the Lower Goru Formation: A case study from Middle Indus Basin Pakistan. *Frontiers in Earth Science*, *10*, 1034874.

Prospectivity



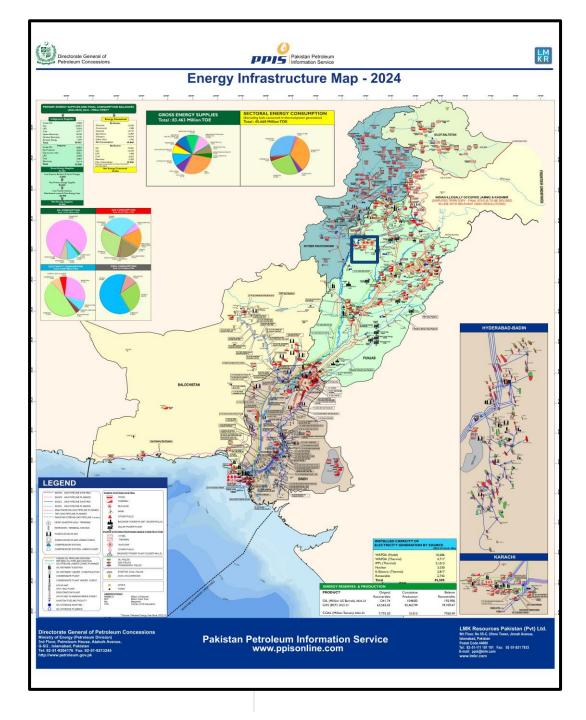
- The Proterozoic rifting caused normal faulting, that may offer traps for Infra-cambrian reservoirs.
- The truncation of Mesozoic and Late Paleozoic reservoirs below the Base Tertiary unconformity could provide a potential trapping mechanism.
- High resolution seismic data can allow to delineate true potential of the block.





Infrastructure Map

- Government support to companies for infrastructure development.
- Gas fields exist near the block.
- Thermal power stations exist near the block.





Investment Benefits

- Low risk, high reward.
- Largest gas discovery in the geographic province.
- Low cost on infrastructure development within limited timeframe.
- Return on Investment within 3 years.
- Attractive government policies for foreign investors.
- Excellent purchase rate set by the Government against the discovered commodity.
- Government will guarantee to buy the gas or oil discovered.
- Attractive price in case of tight gas discovery.



Block Summary

Item	Indicators				
Probable multiple sources in the region	Positive Indicator				
Discoveries in Geographical Province	Positive Indicator				
Nearby Infrastructure	Positive Indicator				
ROI in 3 Years	Positive Indicator				



THANK YOU



www.lmkr.com